Sustaining Environmental Capital: Making it Happen

EcoInforma


President's Council of Advisors on Science and Technology September 12, 2013

Dr. Suzette Kimball
Acting Director
U.S. Geological Survey , U.S. Department of the Interior

Overview



Production of Goods and Services



Storm protection: Louisiana Wetlands



Provisioning: Water Consumption

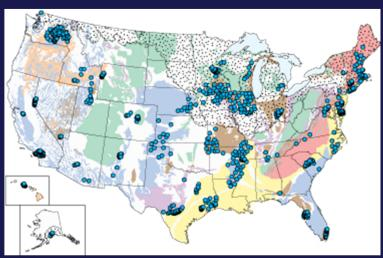


Provisioning: Hunting



Pollination: Monarch butterfly

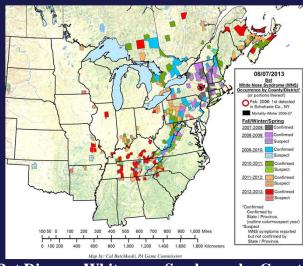
Monitoring and Biodiversity Inventories




Water Quality from Public-Supply Wells



Phenology: Greenness map



Bat Disease: White-nose Syndrome by County



Landsat

Approach

Biodiversity Information Serving Our Nation

PUBLICALY
RELEASED
April 18th

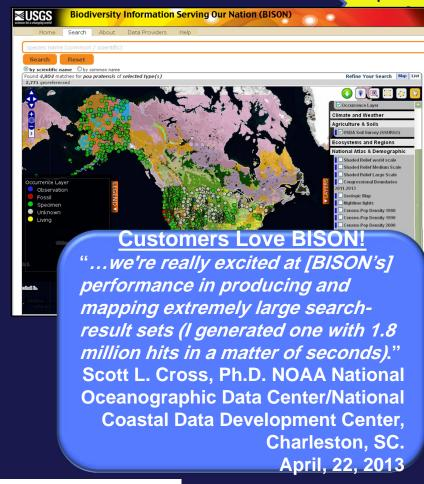
National resource for US Federal and non-Federal biological occurrence data

>111M records and 60 environmental layers

265 data providers – 9 federal agencies & all 50 states

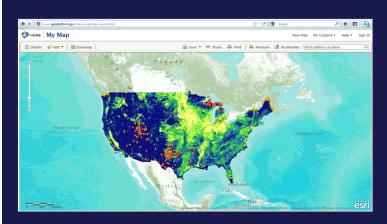
Data from ~750,000 citizen and professional scientists

Serves as the US node of the Global Biodiversity Information Facility (GBIF)



Approach (continued)

Mashability & Extended Web Services



Wolves (BISON), % Natural Cover (EnviroAtlas) & Topography Base (in Geoplatform.gov)

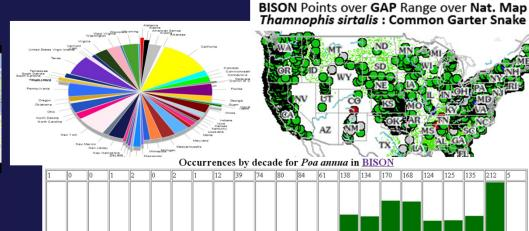
Output Formats (Direct Solr & API) JSON, JSONP, XML SHP, CSV, KML + WMS services

Other User Applications

Mobile Apps
Augmented
Reality & Points
in Vicinity
(in development)







(BISON.USGS.ORNL.GOV)

Moving Forward

- Develop blueprint for implementation
- Interact with stakeholders to ensure we address the most critical issues
- Identify additional potential EcoInforma hubs such as land cover.
- Expand partnership to other agencies and non-governmental organizations

